# Soča Valley

BOVEC • KOBARID • TOLMIN • KANAL • BRDA • NOVA GORICA



JULIAN ALP

#### **DISTANCE FROM AIRPORTS (KM)**

	Ljubljana	Trieste	Venezia	Treviso	Klagenfurt	Zagreb
BOVEC	114	86	178	181	99	280
KOBARID	106	64	164	167	120	260
TOLMIN	90	73	175	177	135	244
KANAL	146	51	153	156	150	267
BRDA (DOBROVO)	140	26	136	131	165	264
NOVA GORICA	127	32	133	136	170	248



# Dolina Soče

#### THE EMERALD SOČA RIVER IS THE MOST BEAUTIFUL RIVER IN SLOVENIA.

Its headwaters spring up in the heart of Triglav National Park, under the steep peaks of the Julian Alps. Over countless centuries, it has carved its way through deep gorges and valleys nestled amongst the Alpine peaks. It weaves through subalpine country, along the vineyard-spotted Brda Hills, to the plains of the Gorica Region where it eventually reaches the Adriatic Sea. The Soča Valley is primarily an untouched natural environment. Throughout the river valley, one can find only a few small, friendly and hospitable towns (**Bovec, Kobarid, Tolmin** and **Kanal**). There are also many picturesque mountain villages and an endless variety of natural wonders and the ruins of the paradise garden of mythical Zlatorog (Gold Horn). Between the right bank of the Soča River and the neighbouring Italy you can find the **Brda region** with a unique landscape shaped by human hands. The first major town centre is **Nova Gorica**, which is situated at the end of the valley. Due to its rich natural features, the Soča Valley remains a key destination for active visitors who are looking to get a little exercise, relax their minds, and open their hearts.



- TRIGLAV NATIONAL PARK 2
  - BOVEC 4
  - KOBARID 8
  - TOLMIN 12
  - KANAL 16
    - BRDA 20
  - NOVA GORICA 24
  - WATER SPORTS 30
    - FISHING 31
    - HIKING 32
  - WALK OF PEACE 34
- SKI RESORT KANIN–SELLA NEVEA 36
- PARAGLIDING AND HANG GLIDING 38
  - CYCLING 39





EXPERIENCE. ADMIRE. RESPECT. PROTECT.

#### TRIGLAV NATIONAL PARK

... is one of the oldest European Parks and the only National Park in Slovenia. It covers the area of the Eastern Julian Alps (84,000 hectares). The highest point of the park is the peak of Mt. **Triglav** (2864 m), which also gave the park its name, whilst its lowest point lies in **Tolmin Gorges** (180 m).

The main objective of the park is to protect and to preserve the outstanding natural and cultural values which can be found among the Alpine peaks, in crystal clear waters, deep-cut gorges, the remains of virgin forests, rich Alpine flowers and the typical animal kingdom and in the outstanding cultural and historical heritage of the area.

Welcome!

#### www.tnp.si

#### Tips

- Dom Trenta Information and Education Centre.
- INFORMATION CENTRE Zelena hiša Kobarid.





#### Code of conduct in the Triglav National Park:

- Respect the customs and traditions of the people who live in the park.
- Do not make any noise so as not to disturb the wildlife.
- Do not pick Alpine flowers.
- Take the waste with you, along with your memories.
- Dogs should be kept on a leash.
- Park trails are intended for hikers and cycling along the trails is not permitted.
- Follow the signs along the trail.
- Leave your vehicles in designated places.
- Outdoor camping is prohibited.

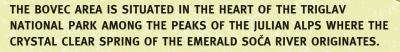








# BOVEC



The town of Bovec is an outdoor sports centre of the Soča Valley. Rafting, kayaking, hiking, cycling, skiing and paragliding are just some of the activities from the wide offer of numerous sports agencies. The turbulent history of the town and diverse cultural heritage allow you to gain new experiences.

The Bovec area with its numerous sights is a popular destination for photographers and filmmakers from all around the world and was also used as the shooting site for the Walt Disney movie The Chronicles of Narnia.

Some people call the Bovec area the land of the Slovenian superlatives:

- the highest-lying mountain road to Mangart's Saddle (2072 m),
- the highest-lying road pass Vršič (1611 m),
- the richest waterfall, the mighty Boka,
- the highest-lying ski slope Kanin–Sella Nevea (2300 m).

Book your accomodation: www.soca-valley.com/booking/en

#### Tips

- ATTEND THE PERFORMANCE OF THE ASSOCIATION 1313.
- VISIT THE GOLF COURSE.
- TAKE A FLIGHT WITH A GLIDER.
- Delight your taste buds with the Bovec cheese, *frika* and *krafi*.
- Take a walk along the Soča Trail.







# Sights

Strengthen your creative powers at the **spring of the Soča River**, under the waterfalls in the Loška Koritnica Valley, under the mighty **Boka Waterfall** or in the fairy-tale environment of the Virje Waterfall. The Bovec area invites you with its high-altitude Karst of the **Kanin mountain range** and with living mountain pastures and family cheese dairies where visitors can take a closer look at the production of the Bovec sheep cheese. Take an ethnologically coloured **Soča Trail**, or historical Walk of Peace, see the collections of the Stergulc House in Bovec and of the TNP Museum in Trenta, admire the church frescoes of painters Jernej from Loka, Tone Kralj, Ivan Grohar and the collection of Nature and History in the **Kluže Fortress**.

Soča



# **Events**

The Bovec area is the stage for various sports and cultural events. Each year, sports enthusiasts look forward to the Bovec Summer Boogie, Bovec Marathon and Hiking Festival. At the Kanin ski resort many events are being organized where visitors are entertained by various musicians.






- EMAUS International old-time skiing competition (Easter Monday)
- Bovec day, Farmer's Games, Trenta Fair (July) and Potato festival (August)
- Bovec Marathon (September)
- Soča Valley Hiking Festival (September, October)

Use public transport: www.soca-valley.com/public-transport





# **KOBARID**



BESIDES THE TOWN OF KOBARID, THE KOBARID AREA ALSO COVERS BREGINJSKI KOT VALLEY, LIVEK AREA, THE GORGE OF TRNOVSKA SOTESKA AND PICTURESQUE VILLAGES UNDER MT. KRN.

The town of Kobarid was put on the map of the world's history by the dramatic events of World War I. Numerous memorials and remains of the Isonzo Front are interconnected in the **Walk of Peace** and are exhibited in the famous **Kobarid Museum**.

The Kobarid area represents a kayaking, paragliding and hiking destination. One of its most visited sights is the mysterious **Kozjak Waterfall**. In Breginjski kot Valley visitors can visit numerous popular bathing spots along the Nadiža River. Mt. Kolovrat which can be accessed from Kobarid as well as from Tolmin offers luxurious views from the Julian Alps to the Adriatic Sea.


The town of Kobarid is also famous as a culinary destination. Distinguished restaurants in the Kobarid area will delight even the most demanding lovers of good food and high-quality wine. The most famous among them is Hiša Franko and its chef Ana Roš, who was named World's Best Female Chef in 2017. Book your accomodation: www.soca-valley.com/booking/en

#### Tips

- VISIT THE KOSEČ GORGE.
- TRUST YOUR PARAGLIDING PILOT.
- Sweeten yourself with the famous local desert kobariški štruklji.









# Sights

All key sights of the Kobarid area – Kozjak Waterfall, Soča Gorge, remains of the World War I, archaeological site Tonocov grad, the Kobarid Museum and the Dairy Museum – are interconnected by the **Kobarid Historical Trail**. In Breginjski kot Valley visitors can admire the remains of the Venetian-Slovenian architectural style. At Vrsno it is possible to visit the birthplace of Simon Gregorčič, one of the most popular Slovenian poets. Village Drežnica attracts visitors with its pilgrimage Church of Sacred Heart, picturesque Forma viva and with interesting private collections.





## **Events**

Events in the Kobarid enrich the prevailing tourist offer; from nature to sports and from heritage to gastronomy. The most authentic event of the area is most certainly the Carnival in Drežnica which carries the tradition from generation to generation through its characteristic wooden face masks.

- Carnival in Drežnica Traditional village carnival custom with original masks: "the beautiful" and "the ugly" (February).
- The Kobarid Fair and Trail Run a traditional Kobarid holiday features a local fair, a running competition and a concert (June).
- Summer beneath Mt. Krn multiday outdoor music and cultural event (June).
- Soča Valley Hiking Festival discovering the beauties of nature and monuments of the past under the guidance of experienced guides (September, October).
- Jestival, Food & Art Festival Gastro-Art fusion prepared by chefs and artists – A compliment to the traditional local desert Kobariški štruklji (October).







# TOLMIN

TOLMIN MOUNTAIN RANGE, BAŠKA GRAPA VALLEY, PLATEAU ŠENTVIŠKA PLANOTA AND THE VASTNESS OF TREBUŠA COMPLETE THE SOUTHERN MOUNTAIN RANGE OF THE JULIAN ALPS.

The town of Tolmin, which sunbathes on the terrace above the confluence of Soča and Tolminka rivers, is the administrative centre of the valley. The town is connected to Most na Soči, which is well-known for its archaeological sites, with an accumulation lake.

In the Tolmin area, the Soča River gets much calmer and therefore more appropriate for kayak beginners and families. Mt. **Kobala** is one of the best paragliding and hang gliding take-offs in Europe. The Tolmin area offers almost unlimited possibilities for mountain biking, whilst its rivers attract fishermen from all around the world.

The picturesque mountain pastures are well-known for the production of the famous **Tolminc Cheese**. Numerous remains of World War I and fortifications from the times of the Rapal Border offer various trips into history. A 100-year old railroad is routed through the Baška grapaValley. With its attractive stone bridges and tunnels it represents a true architectural monument. Book your accomodation: www.soca-valley.com/booking/en

13

#### Tips

- Take a thematic walk into the history of Most na Soči.
- VISIT THE PICTURESQUE ECO VILLAGE ČADRG.
- TRY FRIKA MADE OF
- TOLMINC CHEESE.



Most na Soči



# Sights

The stirring history and the everyday life of the local population through many centuries are exhibited in the **Tolmin Museum** which has a special place reserved for the great Tolmin Peasant Uprising of 1713.

The Tolminka Valley hides the **Memorial Church of the Holy Spirit in Javorca** which is the most beautiful memorial of World War I.

The Tolmin area is a land of living waters. The popular **Tolmin Gorges** – the entry point into the Triglav National Park, the mighty Volarja Waterfalls, wild ravines of Trebuša, easily accessible waterfalls Beri and Sopota represent an inexhaustible source of hiking ideas.







## **Events**

The Tolmin area is a proper stage for various festivals and a destination for lovers of metal, rock, popular, alternative and folk music. The popular festival scene at the confluence of two crystal clear Soča and Tolminka rivers gives a special value to these festivals.

- Organic Festival organic farms offer (May).
- Podbrdo Trail Running Festival Mountain running festival with four competitions: Mini GM4O, Graparski trimček, GM4O, and Ultra Pušeljc Trail (June).
- Soča Outdoor Festival Running, cycling, paragliding, hang-gliding, kayaking and sports climbing competitions – Outdoor sports festival (July).
- Metaldays, Sajeta, Gora Rocka, Punk Rock Holiday, Overjam International Reggae Festival – Summer Music Festivals.
- Paragliding competitions The Tolmin area is a popular environment for many international paragliding and hang gliding competitions (summer).

Use public transport: www.soca-valley.com/public-transport



Tolminska korita



Kanal





# KANAL



#### www.tic-kanal.si

#### Tips

# THE TOWN OF KANAL IS A MEDIEVAL TOWN WITH A RICH CULTURAL HERITAGE.

The most picturesque sight of the town is the **two-arch stone bridge** which divides the town in two. In the centre of Kanal there is the old town centre with the Church of the Assumption, Neptune Fountain, picturesque **square of Kontrada** with the Gothic House, the gallery and the memorial room of the painter and graphic designer Riko Debenjak.

Trails routed on the Kanalski Kolovrat and on the edge of plateau Banjšice offer gorgeous views towards the Veneto and Friuli regions and towards the Julian Alps. By bike, on foot or by car visitors can discover the intact corners of nature, remains of World War I, rich natural and sacred heritage of the countryside and enjoy the gorgeous panoramic views.

#### VISIT PRIVATE ETHNOLOGICAL AND WAR COLLECTIONS IN KANAL, MELINKI, AVŠJE AND KAMBREŠKO.



- Check out the exibitions at the Gallery of Riko Debenjak.
- VISIT PARK PEČNO, A PART OF THE FOREST TRANSFORMED INTO A NATURAL VENUE FOR RECREATIONAL, CULTURAL AND EDUCATIONAL OUTDOOR ACTIVITIES.







# Sights


Besides the town itself, Kanal offers visitors numerous sights and sightseeing points in its vicinity. The most visited are **Marijino Celje in Lig**, the artificial Kanalski Vrh accumulation lake, meteorite in Avče, Savinka Waterfall, Church of St. Ahac in Prilesje and various remains of World War I.



## **Events**

The entire summer is filled with action, entertainment and relaxation. One can visit donkey races, try bleak fishing or attend the traditional competition in jumping off a bridge. When the Soča River slowly washes away the playful summer, a time for cultural events takes place again. The square of Kontrada, with its pleasant old borough centre ambient, becomes the central theatre stage beneath the stars.

- ✤ International meeting of brass orchestras (May).
- Jumping off the bridge International competition in jumping off a 17 m bridge into the Soča River (August).
- Donkey races Entertaining donkey race in Levpa (August).
- ✤ Kogoj's days International festival of modern music in Kanal (September–November).
- Chestnut festival Presentation of the chestnut picking tradition and of the use of chestnuts in the past and in present times, Lig (October).







Grad Dobrovo

#### www.brda.si

#### WELCOME TO THE SUNNY AND SWEET SIDE OF THE WORLD!

The soft Brda hills are dotted with **romantic villages, green vineyards, olive trees and orchards**. Rich cultural and natural heritage, premium quality enogastronomy, diverse possibilities for an active vacation in nature are topped with the hospitality of Brda farms and modern hotels with advanced infrastructure, offering comfort to guests that strive for luxury as well as adventurers who seek for diversity.

The Brda region is known for exquisite **cuisine**: it offers fresh ingredients, tasty and fresh vegetables, home made meats and ... on top of that also **high quality wine**. The Brda wines, especially the autochthonous **rebula**, create a story, full of experiences, memories and joyful gatherings.

#### Tips

- WALK AMONG THE VINEYARDS, ORCHARDS AND OLIVE GROVES.
- TASTE THE ORIGINAL BRDA OLIVE OIL AND AUTOCHTHONOUS REBULA WINE.
- TASTE THE SWEET CHERRIES FROM BRDA AND OTHER FRUITS ALL YEAR ROUND.
- Experience the region itself at traditional events.



- Choose Brda as your wedding destination, for organising a congress or seminar.
- EXPERIENCE APITHERAPY, THE CALMING BUZZING OF BEES.

Vila Vipolže



# Waraton »Junaki vinogradov

## Attractions

**The medieval village of Šmartno**, which nests on the panoramic hill will just astonish you. This is the home of narrow streets, typical Brda houses and local shops with products made by local artists. Walk up to the **panoramic tower in Gonjače**, visit the medieval **castle of Dobrovo** and the most beautiful renaissance **Vipolže Villa**, which will all take you back in time. Those who are interested in the legacy of World War I can **visit the WWI outdoor museum Sabotin – the Park of peace**.

Nature fans can visit the **natural Krčnik bridge** and three river pools that are located nearby and are called **"Hollows" (Kotline)**.





## **Events**

The Brda region preserves its essence through numerous traditional events. Backed by the exceptional natural environment in all seasons, this region is put on the world map of distinguished boutique tourist destinations.

- Brda and Wine food and wine festival in Šmartno. A gourmet experience that includes tastings of world-class wines produced by winemakers from the Brda Hills (April).
- Hiking Festival discovering the beauties and cuisine in Brda (April, May).
- Cherry Festival the most famous and popular event in Brda. The tasty Brda cherries were admired in the imperial Vienna. During the festival time, guests can also visit the Open Cellar Days, a cycling marathon and the Cherry to Cherry Hike (June).
- St Martin's Day is a celebration of young wine which connects wine makers and those who enjoy in a glass or two of excellent wine accompanied by autumn delicacies (November).







Nova Gorica





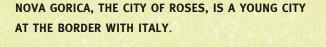
# NOVA GORICA



#### www.novagorica-turizem.com

#### TIPS

- Bungee jumping over the Soča River - Do you dare?
- TASTE WORLD-CLASS WINES IN THE SOLUM WINEBAR.
- VISIT THE KOSTANJEVICA Monastery with the tombs of the Bourbons, the Bourbon garden and the Škrabec Library.
- Take a walk across the unique Mosaic of the New Europe - The Europe Square.
- VISIT INTERESTING EXHIBITIONS AT THE VILLA BARTOLOMEI.



It is a perfect starting point for visiting Venice, Adriatic Sea or the Julian Alps. In the wider region, the city of Nova Gorica is especially known as a **gaming centre**, as it offers plenty of entertainment and interesting events in its modern entertainment centres. The city is surrounded with a beautiful natural environment, gardens full of roses, the parks of Nova Gorica and the neighboring Panovec town forest, mysterious Karst phenomena and with 100-year old trees in the **Trnovo Forest**.

The city also boasts a range of distinguished restaurants, whilst visitors can try traditional rustic delicacies in one of the many typical tourist farms in the vicinity. Nova Gorica is an ideal place for the connoisseurs and lovers of top-class wine, as it is an intersection point of Vipava, Karst and Brda wine districts.









## Sights

There are two interesting hills rising above the town of Solkan. Mt. **Sabotin** with the remains of World War I organized in the Peace Park and Mt. **Sveta gora** which is a famous pilgrimage centre.

High above the Soča River the **Solkan Bridge** elegantly spans across the river. With its large span it is the largest stone arch railway bridge in the world. By the Soča River it is possible to visit a modern kayak centre or the adrenaline »Soča Fun Park« which offers adventure to families and more demanding visitors.

Across the Solkan Bridge, the Bohinj railroad is operational ever since 1900. Visitors can take a train ride along the **Bohinj railroad** in the museum train, which in the past transported our ancestors, and admire the beauties of the emerald Soča River.



The Franciscan monastery in Kostanjevica houses the **crypt** of the last descendants of the French **Bourbon royal dynasty**, the Škrabec library and a collection of Bourbon roses.

### **Events**

Besides the numerous interesting events in Solkan the kayak centre by the Soča River hosts many national and international white-water competitions. The programme of events is also diversified by the summer events in Nova Gorica, like the International Meeting of Saxophone Players or other festivals. The countryside of the city of Nova Gorica is being revived by traditional thematic events and celebrations which delight visitors with culinary, cultural and musical events.

Each year, the centre of Nova Gorica hosts different events and colourful experiences both in the summertime and in the festive month of December.

- International Exhibition of Christmas Crib on Sveta Gora – in the Franciscan monastery on Mt. Sveta gora (December, January).
- Rose festival Central spring cultural-social event (May).
- Furenga Traditional two-day festival which demonstrates the cutting and the transportation of the maypole. (April)
- Soča Rowing Regatta Traditional race on the Soča River with kayaks, canoes and rafts (September).

Goriški radič

Four Flavours of St. Martin's in the City – Traditional pre-St. Martin's Day celebration (October).

## Water activities on the Soča River and the Koritnica stream

are only permitted **between 9 a.m. and 6 p.m.** from 15th March to 31st October.

- It is strongly recommended that visitors are accompanied by experienced and qualified local guides.
- All such activities are undertaken at one's own risk.
- Access to the river is only allowed at specially marked places.
   To use the above mentioned places to enter or exit the river it is necessary to have a permit.
- Camping is only permitted in the designated campsites.
- Any breach of regulation is liable to a fine in accordance with the Municipal Order.
- Respect the nature and park your vehicles only in designated parking spaces!






Jily

Kluže

**İ** 

# Adventure in nature



# Water sports

Each year, from April until October, the rapids of the emerald Soča River become a popular challenge for lovers of water sports. Besides numerous kayakers, each year an ever increasing number of visitors descend down the Soča River in **rubber boats** with the help of experienced guides of local sports agencies. Visitors who would like to experience the waters of the Soča River more intensively decide to take an organized descent with a **river** bob or decide to explore the picturesque gorges and pools of the tributaries of the emerald beauty with the help of experienced guides. The distinctive blue-green **lake at Most na Soči** where the river »rests« attracts tourists who prefer a peaceful ride in the river boat. During the summer, the Soča River is also very pleasant to take a swim in. Even more popular rivers for such pleasures are the Nadiža and Idrijca rivers which are considerably warmer than the Soča River.

# Fishing

The Soča River and its tributaries are a **paradise for fly fishing** which is the only allowed form of fishing in the Soča Valley. Fly fishermen are very enthusiastic about the famous **Soča Trout**. Although the waters of the Soča River also present a home to brown trout, rainbow trout and graylings the giant olive-green marmoreal fish, also called *Salmo Marmoratus*, claims the special prize in the emerald courts of the Soča River. It lives in the secluded, hard to reach parts of the watercourse of the Soča River, and can grow up to 140 cm in length and can reach up to 24 kg in weight. Fishing permits can be bought from authorized dealers. The fishing season lasts from April until the end of October.









# Hiking

#### Kolovrat

#### THE SOČA VALLEY IS A LUXURIOUS HIKING SELF-SERVICE CENTRE WHERE EVERYONE CAN FIND THEIR FAVOURITE CHOICE.

From friendly hikes to nearby sights, strolls by the Soča and other rivers, explorations of ancient forests or discoveries of already forgotten trails to strolls along the sightseeing ridges, ascents on mountain peaks or true alpine climbing ascents over the steep mountain walls.

The Soča Trail is an educational trail in the Triglav National Park, which winds along the young Soča River through the Trenta Valley. The Slovenian Hiking Trail and Via Alpina are routed across the highest peaks and ridges of the Julian Alps at the northeast edge of the valley. The Walk of Peace follows battle lines of World War I through the entire valley, whilst the Old Border Trail follows fortifications from the times between the two World Wars. The European Footpath E7 crosses the valley crosswise from the river Nadiža to Baška grapa Valley. In the lower part of the valley, the Path of the Three Temples interconnects three renowned pilgrimage centres – Sveta gora, Marijino Celje and Stara gora. The youngest of the longdistance trails are Juliana Trail, a trail around the Julian Alps, and the Alpe Adria Trail, which connects Mt. Grossglockner with the Adriatic Sea through the valley and across the Brda region. There are also hundreds of shorter tourist and hiking trails routed between the above mentioned trails.





#### Vie ferratas

The Soča Valley is a starting point for some of the most picturesque vie ferratas in the Julian Alps. These routes are intended only for experienced hikers or hikers accompanied by guides!

34 Date Pitto Cave school Lift the Morrison V. Margain (visit HI PILLIPE KORITSICA 1000 A Jaine 1945 Pintil Prodel PERMIT AND Loo · Breatly sellà Nervei, 1 VI.Son Rombers U Berska Cristianer 151 Ch L ADAS KAHAR Bovec 9 Socia Kal Kontaca aysky narodni park S (Ber 1997) Chifferen E 0 L 2498 Lette 0 Krusti 0-1 Stpenica

Sud Hitt futine. Slux BREGINJSKI KOJ, Bojene V. Begater Manco Bo TINCHT Ripcey Laz 1. Drepretike Ray BOHISJ Ken Bohinjska 2.24 Kned Kobarid Bistrica Staro Lodes Torminiske Ravite Svino Smith intit. - Hole 100 **HOYSAU** Cross agent Witne M. Man Marinar ROBIOSCO Knethe Ray (EW Strate MAL Stypith  $\hat{\mathbf{A}}$ Chillen Livek Kin Robilio glava Marsieu Tolmin

Doxe

Arrobianx

Redox

ORLIUKA

Keprint

Gogd

Debela por

Mojstrana

ь

-E

Srednja

0

P

240

Trislav

L

Prince

100

Konteres

A

m

Iop 1475 5450 Masseria Polutini Hudaubse Cepietischis Prepetino Masarolis Materole Voic# Uubini. Konthica Porteacco Sevogra Kneze // E Citdig Cigni Modretce Most Modres Zakoica Crahevo SLAVIA BENESKASLOVENI 2 VENETA - BACO Bukovó 1/2 1.1 Postar Ponkni 7 Zahrit Presterita Crehek. Torrisano Territatia tregna ENTRIS San Pietro - -KA PEASOTA Cerkno 3 Vernasso Dol Semai ō Doble Kanalski Lom Atzade S Leonardo Sentviška Gora -ph inizo. Rayne Rotini V. 140 Ptapetno Brdo Purşessimó 6460 100

Bind Augas .5 1 Strete Cividale 13.0 -.... Bodre<sup>2</sup> LADPE Philip SACRES Trebuse del Friuli Kanal Coleria vas CASE/ Kat SU maiski Wrth Gaciano 018092 Korada Biz C.I Artiova Oblahov svit Aune Banjsce 1.mana Gold Bride Koloste Plani -Deskle Cepovan 100 Prepotto Lokowc **Idrigske Krnice** œ. Gor Kanomija 1 rshe Ravne Ń Ling Sp. Kanomia 170 t

8 8-Vojsko Gonjace ist? **Fodiaks** Sr. Kanomia 1 Lokw 24 V. Celevini 00 STOR. 7 Potoly. Kojska 1. Smartho 1121 soni. Grow Octore brage sazaha 4 IBONJE 5 200.00 Hum Voqlarj + Vacity - 1 Con 5-Ei0 Reinica M. Golds R del Collio Solkan 4 inh. Cormons Tinova

#### 0 NOVA GORICA R. Pum KI Kromberk Smitel Bahovi Capitive destrine GORIZIA G IGHIONI LD Rožna 0 20 Ozeyan Presmeja Alsovica Dolina Borghan Caren Zectiog Vitovije Stars Cors L V: Moderson Pr Otice Oblively Semples Mossa Sempeter S. Lorenzo Osel 12 7 Corona Mariano Raune Kon Vogrsko J Crite Vrtojba Sinji vely

Matovia Gojače Vitovin Stomaz Lekavić grie prisoniza Prvačina 1 Bukovica a mi Miren Bahaw Kample Ajdovščina 24000 Constant Zebosca LIN Barn Rente Potoce Gradisca Ceste Romans Crehovie Graditice Debravite

# The Walk of Peace

**FROM THE JULIAN ALPS TO THE ADRIATIC SEA**, the Walk of Peace interconnects the remains of world war I, fortifications, military and sacral memorials, sites of former battles, natural sights and tourist providers along the entire area of the onetime Isonzo Front. The most interesting points along the Walk of Peace are outdoor museums arranged on the authentic locations of front lines (Ravelnik, Čelo, Zaprikraj, Kolovrat, Mrzli vrh, Mengore, Prižnica, Vodice, Škabrijel and Sabotin), the Kluže Fortress, Charnel Houses in Kobarid and Tolmin, the Memorial Church of the Holy Spirit in Javorca, and numerous military cemeteries and chapels. The Walk of Peace tells stories of the past and of the present everyday life, allows genuine experiences, keeps the memory of the victims of war and promotes the value of peace.

Is a right choice for everyone who wishes to spend their leisure time actively, experience magnificent views and beauties of nature, learn about history and culture, meet the locals, experience the lifestyle of today and taste delicious local food. It is suitable for hikers and cyclists, whilst some of the sights can also be accessed by car or by bus.

We recommend you to take guided tours with local tourist guides.

**THE ISONZO FRONT** was part of the southwest front which in World War I ran between the Italian and the Austro-Hungarian armies from the pass of Stelovio on the Swiss-Italian Austrian border to the Adriatic Sea. Within 29 months of fighting, from May 1915 until October 1917, twelve Isonzo battles took place, in which approx. 300.000 soldiers lost their lives. The last battle was a decisive one and is known as »The Miracle of Kobarid«.

#### Long distance trail

- 🗕 🗕 🗕 Soča Trail
- **1** Slovenian Hiking Trail
- --- Via Alpina
- --- Walk of Peace
- -0⁄&-
- Old Border Trail Path of the Three Temples Alpe Adria Trail Juliana Trail

#### www.potmiru.si



#### **Ernest Hemingway**

The world-famous American writer also experienced the battles of the last year of World War I as volunteer medical orderly and ambulance driver. For the scenery of his historical novel **"A Farewell to Arms"** 

> he used the Isonzo Front.



Discover the drama of nature and history from the Alps to the Adriatic.



THE KANIN-SELLA NEVEA SKI RESORT ATTRACTS NUMEROUS LOVERS OF NATURAL SNOW AND ALL VISITORS WHO WOULD LIKE TO ENJOY IN THE SKI BEACH OVERLOOKING THE ADRIATIC SEA.

# SKI RESORT KANIN–SELLA NEVEA

30 km of carefully stamped ski slopes and 5-km-long descent from the saddle to the valley in Sella Nevea with the height difference of 1200 m classify the Kanin ski resort as one of the largest Slovenian ski resorts.

Ski holidays in the Soča Valley are also diversified by other winter experiences: Organized **sledding** on arranged sledding trails, **snowshoeing**, **cross-country skiing**, **ice climbing** and **ice skating**.

During the summer Mt. Kanin becomes a very popular sightseeing point as the cableway offers an extremely comfortable access to the altitude of 2.202 m. The last cableway station represents a starting point for attractive **high-altitude hiking trips** and climbing ascents, whilst the Kanin mountain range represents the destination for the most demanding descents into the deepest abysses of the Julian Alps, which are reserved for the experienced cavers.

#### Backcountry skiing

Many mountain peaks above the valley are suitable for backcountry skiing. We recommend the backcountry skiing accompanied by mountain guides.





PARAGLIDING AND HANG GLIDING

Perfect conditions are the reason for the fast development of paragliding and hang gliding and for series of competitions on both national and international levels, which take place in the Soča Valley each year. **Tandem flights** can also represent an exciting diversification of holidays in the Soča Valley. The main take-offs are all accessible by car, whilst the landing places and information boards are all well-arranged.

#### The most important take-offs

- Mt. Stol (1.400 m) above the town of Kobarid is a perfect take-off for paragliding pilots as it is located above the inversion layer of the atmosphere throughout the whole year.
- Mt. Kobala (1.080 m) above the town of Tolmin is a popular paragliding as well as hang gliding take-off. It is a perfect starting point for long cross-country flights on the southern crests of the Julian Alps.
- Mt. Lijak (501 m) in the vicinity of the city of Nova Gorica is the only take-off which offers enough warm air currents for paragliding even in the winter months.
- Mangart Saddle (1.960 m) is the highest take-off in Slovenia.

# Perfect combination to enjoy in the air

- ✤ Outstanding warm air currents
- STEEP MOUNTAIN SLOPES
- UNFORGETTABLE PANORAMIC VIEWS

38

# Cycling

Cycling is most certainly one of the most appropriate but also one of the most interesting ways to explore the Soča Valley and its mountain background and Brda. Due to the extreme diversity of the terrain, one can choose between easier, family appropriate trips, and more demanding mountain ascents. Numerous forest trails, roads and cart tracks offer mountain bikers unlimited possibilities, whilst less demanding cyclists can take a ride on gentler valley roads and roads across certain plateaus. Between the town of Solkan and the village of Plave there is a well-arranged family-friendly cycling trail running along the Soča River.

These numerous cycling trails are all marked and described in cycling guidebooks and on maps, whilst in the natural environment very few of them are marked.

The growing popularity of cycling is confirmed by the numerous events:

- Soča Outdoor Festival,
- Cycling across plateau Šentviška planota,
- Heroes of the Vineyards Cycling Marathon.



# **OVERVIEW OF SPORTS ACTIVITIES AND OTHER OFFER**

Sports activities	BOVEC	KOBARID	TOLMIN	KANAL	BRDA	NOVA GORICA
Rafting	x	х	X			
Kayaking	x	x	x			x
Hydrospeeding	x	x			nasi Sana ang ang ang ang ang ang ang ang ang	
Canyoning	x	x	x			
Stand up paddle			x			BI <b>X</b> A
Fishing	x	x	x	x	х	x
Hiking	х	х	x	X	х	x
Alpine climbing	x	x	x			
Sports climbing	x	x	x	x		X
Ice climbing	x	x	x			
Skiing	x					
Backcountry skiing	x	x	x			
Sledding	X					x
Paragliding	x	x	x			x
Hang gliding			x			x
Cycling	x	x	x	x	x	x
Downhill	x			x		
Monster roller	x					
Horseback riding	x	x	x			x
Adrenaline park	x	x				x
Bungee jumping						x
Zip line and Flying fox	x					X.
Golf and Footgolf	x					
Skydiving	x					

Other offer	BOVEC	KOBARID	TOLMIN	KANAL	BRDA	NOVA GORICA
Natural bathing areas	x	x	x	x	x	x
Outdoor schools	x	x	x	x	x	x
Alpine camps	x	x	x	x		x
Team building programmes	х	x	х		x	x
MICE	x	x	x		x	x
Congress tourism	x	x	x		x	x
Casino		x			x	x

## SUPERLATIVES OF THE SOČA VALLEY

- SOČA the most beautiful Slovenian river.
- **TRIGLAV** the highest Slovenian mountain (2. 864 m, Trenta).
- **KANJAVEC** the highest Slovenian Alpine wall (1.470 m, Trenta).
- **KANIN** the highest Slovenian ski resort (2.292 m).
- **BOKA** the mightiest Slovenian waterfall (106 m, beneath Kanin).
- CEHI 2 the deepest Slovenian cave (1.502 m, Kanin).
- MIGOVEC SYSTEM the longest researched Slovenian cave system (41.800 m, Tolminski Migovec).
- KOBARID MUSEUM the winner of the EMYA award (European Museum of the Year Award).
- JAVORCA the most beautiful memorial of World War I, placed on the UNESCO's Tentative Heritage List (Tolminka Valley).
- **ROAD TO MANGART'S SADDLE** the highest-lying Slovenian road (2.072 m).
- SOLKAN BRIDGE the railway bridge with the largest stone arch in the world (85 m).
- KAMP KOREN KOBARID, the first Slovenian camp to win the EU Daisy Eco-Label.
- **PERLA** the largest casino in Europe (Nova Gorica).
- SOČA TROUT endemic fish of the Adriatic watercourse.
- **PROTECTED LOCAL PRODUCTS**: Bovec Cheese (sheep), Tolminc Cheese (cow).
- VILA VIPOLŽE the most beautiful Renaissance villa in Slovenia.
- **KLET BRDA** the largest wine cellar in Slovenia.
- **OLIVE TREES** the northernmost Mediterranean olive orchards.
- **BRDA REGION** the finest wine-growing region in Slovenia.
- **THE WALK OF PEACE** World War I Heritage, UNESCO Tentative List.
- ANA ROŠ was named World's Best Female Chef in 2017 by the World's 50 Best Restaurants Academy (Hiša Franko).















#### Information and reservations

#### **TIC Bovec**

Trg golobarskih žrtev 22, SI-5230 Bovec **T:** +386 (0)5 302 96 47 **E:** info.bovec@dolina-soce.si



**TIC Kobarid** 

www.soca-valley.com

Trg svobode 16, SI-5222 Kobarid **T:** +386 (0)5 380 04 90 **E:** info.kobarid@dolina-soce.si

#### **TIC Tolmin**

Petra Skalarja 4, SI-5220 Tolmin **T:** +386 (0)5 380 04 80 E: info.tolmin@dolina-soce.si

OBČINA KANAL OB SOČI







www.tic-kanal.si **TIC Brda** Šmartno 13, SI-5111 Kojsko

# **TIC Nova Gorica**

**E:** tic@brda.si

www.brda.si

**T:** +386 (0)5 395 95 95

Delpinova ulica 18 b, SI-5000 Nova Gorica **T:** +386 (0)5 330 46 00 **E:** tzticng@siol.net www.novagorica-turizem.com

**Triglav National Park Information Centre Dom Trenta** 

Na Logu, Trenta, SI-5232 Soča **T:** +386 (0)5 388 93 30 E: dom-tnp.trenta@tnp.gov.si www.tnp.si

ISSUED BY: DMO Dolina Soče, 2019 • TEXT: RDO Smaragdna pot • TRANSLATION: Prevekso d.o.o., Doris Sodja • MAPS: Kartografija d.o.o., Jaka Modic • PHOTOS: Marijan Močivnik, Aleš Fon, arhiv Fundacije Poti miru v Posočju, arhiv Golf kluba Bovec, Janko Humar, Matjaž Klemenčič, Andraž Krpič, Matevž Lenarčič, Miljko Lesjak, Rafael Marn, Oton Naglost, Tomaž Ovčak, Leo Caharija, Aleš Fevžer, Aleš Frelih, Matej Vranič, Janez Pukšič, Srdjan Živulović, Dan Briški, Claudio Costerni, David Štulc Zornik, Mitja Madon, Bruno Bizjak, arhiv TIC Kanal, Miran Krapež, Jure Škrlep, Damijan Simčič - ZOSO, Aleš Srnovršnik, Jure Batagelj, Klemen Batagelj, Nea Culpa, Jošt Gantar, arhiv ZTKMŠ Brda • DESIGN: Ivana Kadivec, Jaka Modic • PRINTED BY: Nonparel d.o.o. • EDITION: 25.900

## **TIC Kanal** Pionirska ulica 2, SI-5213 Kanal

**T:** +386 (0)5 398 12 13 E: tic.kanal@siol.net